U.S. DEPARTMENT OF HOMELAND SECURITY FEDERAL EMERGENCY MANAGEMENT AGENCY National Flood Insurance Program

ELEVATION CERTIFICATE

IMPORTANT: Follow the instructions on pages 1–9.

OMB No. 1660-0008

Expiration Date: July 31, 2015

SECTION A – PROPERTY INFORMATION					FOR INSURANCE COMPANY USE	
A1. Building Owner's Name Robert and Nancy Read				Policy Number:		
A2. Building Street Address (including Apt., Unit, Suite, and/or Bldg. No.) or P.O. Route and Box No. 8750 N. Callahan Road					Company NAIC Number:	
City Prescott		State AZ	ZII	P Code 8630 5		
A3. Property Description (Lot and Block Numbers, Tax Parce APN 100-20-027 / Lot 187 of American Ranch P		escription, etc.)				
 A4. Building Use (e.g., Residential, Non-Residential, Addition A5. Latitude/Longitude: Lat. 34°40'08" A6. Attach at least 2 photographs of the building if the Cert A7. Building Diagram Number 1B. A8. For a building with a crawlspace or enclosure(s): a) Square footage of crawlspace or enclosure(s) 	Long. 112°32 ificate is being use	d to obtain flood i A9. For a	insurance. a building with an atta Square footage of atta	iched garage	sq ft	
 b) No. of permanent flood openings in the crawlspace of enclosure(s) within 1.0 foot above adjacent grade c) Total net area of flood openings in A8.b d) Engineered flood openings? ☐ Yes ☒ No 	c) Total net area of flood openings in A8.b 0 sq in c) Total net area of flood openings in A9.b 0 sq in					
SECTION B – FLOO	D INSURANCE I	RATE MAP (FIR	RM) INFORMATION	V		
B1. NFIP Community Name & Community Number Yavapai County / 040093	B2. Cour	nty Name porated Yavapa	ai County		3. State rizona	
B4. Map/Panel Number B5. Suffix B6. FIRM Index 04025C1666 G 09/03/201	Date B7. FIRM Revis	Panel Effective/ sed Date 9/03/2010	B8. Flood Zone(s) AE	B9. Base Flo	od Elevation(s) (Zone pase flood depth) 5047.2	
B10. Indicate the source of the Base Flood Elevation (BFE) da		•	em B9:			
☐ FIS Profile ☐ FIRM ☐ Community Determined ☐ Other/Source: ☐ B11. Indicate elevation datum used for BFE in Item B9: ☐ NGVD 1929 ☐ NAVD 1988 ☐ Other/Source: ☐ B12. Is the building located in a Coastal Barrier Resources System (CBRS) area or Otherwise Protected Area (OPA)? ☐ Yes ☐ No Designation Date: ☐ CBRS ☐ OPA						
SECTION C – BUILDIN	IG ELEVATION I	NFORMATION (SURVEY REQUIRI	ED)		
 C1. Building elevations are based on: ☐ Construction *A new Elevation Certificate will be required when const C2. Elevations – Zones A1–A30, AE, AH, A (with BFE), VE, V1 	ruction of the build -V30, V (with BFE)	, AR, AR/A, AR/AE	E, AR/A1–A30, AR/AH	▼ Finished Cons		
C2.a–h below according to the building diagram specifie Benchmark Utilized: American Ranch Benchmark		erto Rico only, ent /ertical Datum: <u>N</u>				
Indicate elevation datum used for the elevations in item Datum used for building elevations must be the same a	s a) through h) bel	ow. 🗌 NGVD 192	29 🛚 NAVD 1988 [
a) Top of bottom floor (including basement, crawlspace,	or enclosure floor	5049 5	Check the mea	asurement used ☐ meters	l.	
b) Top of the next higher floor		N/A	feet	☐ meters		
c) Bottom of the lowest horizontal structural member (V	Zones only)	N/A	feet	☐ meters		
d) Attached garage (top of slab)		5049 . 2	X feet	☐ meters		
e) Lowest elevation of machinery or equipment servicing the building						
f) Lowest adjacent (finished) grade next to building (LAG)						
h) Lowest adjacent grade at lowest elevation of deck or stairs, including 5048 . 4 ☐ meters structural support						
SECTION D – SURVEYOR, ENGINEER, OR ARCHITECT CERTIFICATION						
This certification is to be signed and sealed by a land surveyor, engineer, or architect authorized by law to certify elevation information. I certify that the information on this Certificate represents my best efforts to interpret the data available.						
I understand that any false statement may be punishable by fine or imprisonment under 18 U.S. Code, Section 1001. ☑ Check here if comments are provided on back of form. Were latitude and longitude in Section A provided by a ☑ Check here if attachments. (Pictures, Pages 3-4) licensed land surveyor? ☐ Yes. ☒ No						
Certifier's Name Jason O'Brien License Number 46473 JASON JASON JASON						
Title Vice President	Company Name			7/16/14 // //		
Address 1650 Willow/Creek Road	City Prescott	State ZIP Code			o Solution Solution	
Signature	Date 07/16/2014	Telephone		11	(PIRES 6-30-16	

ELEVATION CERTIFICATE, page 2

IMPORTANT: In these spaces, copy the corresponding information from Section A.				FOR INSURANCE COMPANY USE		
Building Street Address (including Apt., Unit 8750 N. Callahan Road	, Suite, and/or Bldg. No.) or P.O. Rou				olicy Number:	
Prescott	State AZ	ZIP Code 86305		C	ompany NAIC Nu	mber:
SECTION D -	SURVEYOR, ENGINEER, OR A	RCHITECT CE	RTIFICAT	TION (CON	ITINUED)	
Copy both sides of this Elevation Certificate	for (1) community official, (2) insura	ance agent/comp	any, and (3) building o	wner.	
100-year effective BFE. The located on the front side tow	engineered fill about June 2006 e elevation listed in C2.e is the a rard the right side. The elevation ne rear side toward the left side	A/C unit, locate n listed in C2.g	d on the I	eft side. T	he elevation	listed in C2.f is
Signature	_	Date 07/16/2	014			
SECTION/E - BUILDING ELEVATION	ON INFORMATION (SURVEY N	OT REQUIRED) FOR Z	NE AO AI	ND ZONE A	(WITHOUT BFE)
For Zones AO and A (without BFE), complete For Items E1–E4, use natural grade, if availa	ble. Check the measurement used.	In Puerto Rico or	nly, enter m	eters.		
E1. Provide elevation information for the follograde (HAG) and the lowest adjacent gra	de (LAG).					
 a) Top of bottom floor (including baseme b) Top of bottom floor (including baseme 	775 46 76544		100000000000000000000000000000000000000	☐ meters ☐ meters	above or	☐ below the HAG.☐ below the LAG.
E2. For Building Diagrams 6–9 with permane						
the next higher floor (elevation C2.b in the				meters		below the HAG.
E3. Attached garage (top of slab) is	_		feet	☐ meters	above or	below the HAG.
E4. Top of platform of machinery and/or equ	ipment servicing the building is $$	s	feet	☐ meters	☐ above or	\square below the HAG.
E5. Zone AO only: If no flood depth number is ordinance? Yes No Unknow	s available, is the top of the bottom vn. The local official must certify thi			e with the co	ommunity's floo	odplain management
SECTION F -	PROPERTY OWNER (OR OWN	ER'S REPRES	ENTATIVE) CERTIF	CATION	
The property owner or owner's authorized rep				hout a FEM/	A-issued or cor	nmunity-issued BFE) or
Zone AO must sign here. The statements in Property Owner or Owner's Authorized Repres		ne best of my kno	owiedge.			
Froberty Owner of Owner's Authorized Repres	Sentative's Name					
Address		City		State	ZIP C	ode
Signature		Date		Teleph	one	
Comments						
					☐ Check	here if attachments.
	SECTION G - COMMUNITY II	NFORMATION	(OPTION	AL)		
The local official who is authorized by law or or G of this Elevation Certificate. Complete the a						
G1. The information in Section C was ta						
who is authorized by law to certify e	levation information. (Indicate the	source and date	of the elev	ation data i	n the Commen	its area below.)
G2. A community official completed SectG3. The following information (Items G4)	The state of the s	and the same of th			issued BFE) or	Zone AO.
G4. Permit Number	G5. Date Permit Issued	G6. (Date Certifi	cate Of Com	npliance/Occup	pancy Issued
		I Improvement				
G8. Elevation of as-built lowest floor (including	A STATE OF THE PARTY OF THE PAR			□ meters		
G9. BFE or (in Zone AO) depth of flooding at	the building site:			meters		
G10.Community's design flood elevation:	<u>~</u>		☐ feet	□ meters	Datum	
Local Official's Name		Title				
Community Name		Telephone				
Signature		Date				
Comments						
					□ Check	here if attachments.


BUILDING PHOTOGRAPHS

See Instructions for Item A6.


IMPORTANT: In these spaces, copy t	FOR INSURANCE COMPANY USE	
Building Street Address (including Apt 8750 N. Callahan Road	Policy Number:	
City Prescott	State ZIP Code AZ 86305	Company NAIC Number:

If using the Elevation Certificate to obtain NFIP flood insurance, affix at least 2 building photographs below according to the instructions for Item A6. Identify all photographs with date taken; "Front View" and "Rear View"; and, if required, "Right Side View" and "Left Side View." When applicable, photographs must show the foundation with representative examples of the flood openings or vents, as indicated in Section A8. If submitting more photographs than will fit on this page, use the Continuation Page.





Front Right View:



ELEVATION CERTIFICATE, page 4


BUILDING PHOTOGRAPHS

Continuation Page

IMPORTANT: In these spaces, copy the corresponding information from Section A.			FOR INSURANCE COMPANY USE
Building Street Address (including Apt., Unit, Suite, and/or Bldg. No.) or PO. Route and Box No. 8750 N. Callahan Road			Policy Number:
City	State	ZIP Code	Company NAIC Number:
Prescott	AZ	86305	

If submitting more photographs than will fit on the preceding page, affix the additional photographs below. Identify all photographs with: date taken; "Front View" and "Rear View"; and, if required, "Right Side View" and "Left Side View." When applicable, photographs must show the foundation with representative examples of the flood openings or vents, as indicated in Section A8.





FEMA Form 086-0-33 (7/12) Replaces all previous editions.