U.S. DEPARTMENT OF HOMELAND SECURITY Federal Emergency Management Agency National Flood Insurance Program

OMB No. 1660-0008 Expiration Date: November 30, 2018

ELEVATION CERTIFICATE

Important: Follow the instructions on pages 1-9.

Copy all pages of this Elevation Certificate and all attachments fo	r (1) community official	, (2)) insurance agent/company	, and ((3) building o	wner.
---	------	----------------------	-------	---------------------------	---------	----------------	-------

	SECT	ION A - PROPERTY	INFOR	MATION		FOR INSU	RANCE COMPANY USE		
A1. Building Owne SHANNON ROBER						Policy Num	nber:		
A2. Building Street Box No. 2994 S. HILLTOP D		luding Apt., Unit, Suite	e, and/o	r Bldg. No.) or P.O.	Route and	Company N	NAIC Number:		
City CAMP VERDE				State AZ	~	ZIP Code 86322			
A3. Property Desc 404-15-115	ription (Lot ar	nd Block Numbers, Ta	x Parce	l Number, Legal De	escription, etc.)				
A4. Building Use (e	e.g., Resident	tial, Non-Residential, A	Addition	, Accessory, etc.)	RESIDENTIAL				
A5. Latitude/Longit	ude: Lat. 34	°31'32"	Long. 1	11°47'18"	Horizontal Datur	n: 🗌 NAD	1927 🔀 NAD 1983		
A6. Attach at least	2 photograph	ns of the building if the	Certific	ate is being used to	o obtain flood insur	ance.			
A7. Building Diagra	m Number	6							
A8. For a building v	with a crawlsp	pace or enclosure(s):							
a) Square foot	age of crawls	space or enclosure(s)		800 sq ft					
b) Number of p	permanent flo	od openings in the cra	awlspac	e or enclosure(s) w	ithin 1.0 foot above	e adjacent gr	rade 0		
c) Total net are	ea of flood op	enings in A8.b) s	sq in					
d) Engineered	flood opening	gs? 🗌 Yes 🖂 N	0						
A9. For a building v	vith an attach	ed garage:							
		ed garage0		sa ft					
		od openings in the att			ot above adjacent	arade	0		
					or above adjacent		0		
	c) Total net area of flood openings in A9.b sq in								
d) Engineered	flood opening	gs? □ Yes ⊠ N	0						
	SE	CTION B - FLOOD II	NSURA	NCE RATE MAP	(FIRM) INFORMA	TION	_		
B1. NFIP Communi CAMP VERDE #04		ommunity Number		B2. County Name YAVAPAI			B3. State		
CAIVIF VERDE #04	0131			TAVAPAI			AZ V		
B4. Map/Panel Number	B5. Suffix	B6. FIRM Index Date	E	IRM Panel ffective/ evised Date	B8. Flood Zone(s	(Zo	se Flood Elevation(s) ne AO, use Base od Depth)		
04025C2195	G	09/03/2010		/2015	AE	3149.7			
		Base Flood Elevation (epth entered in Iten	n B9:			
B11. Indicate eleva	tion datum us	sed for BFE in Item BS	9: 🗌 N	GVD 1929 🛛 NA	VD 1988 🗌 Ot	her/Source:			
B12. Is the building located in a Coastal Barrier Resources System (CBRS) area or Otherwise Protected Area (OPA)? 🗌 Yes 🔀 No									
Designation Date:									

ELEVATION CERTIFICATE	OMB No. 1660-0008 Expiration Date: November 30, 2018				
IMPORTANT: In these spaces, copy the co	FOR INSURANCE COMPANY USE				
Building Street Address (including Apt., Unit, 2994 S. HILLTOP DRIVE	Suite, and/or Bldg. No.) or P.O. Route ar	nd Box No.	Policy Number:	
City CAMP VERDE	State AZ	ZIP Code v 86322	9	Company NAIC Number	
SECTION C - B	UILDING ELEVATION	INFORMATION	(SURVEY R	EQUIRED)	
 *A new Elevation Certificate will be req C2. Elevations – Zones A1–A30, AE, AH, A Complete Items C2.a–h below according Benchmark Utilized: ERM 156 	A (with BFE), VE, V1–V3 ng to the building diagra Ve	of the building is 30, V (with BFE), <i>i</i> m specified in Iter rtical Datum: <u>3143</u>	complete. AR, AR/A, AR/ m A7. In Puert	/AE. AR/A1–A30. AR/AH	AR/AO
Indicate elevation datum used for the e		ough h) below.			
Datum used for building elevations mus a) Top of bottom floor (including baser b) Top of the next higher floor			3151. 3 N/A.		ent used. eters eters
c) Bottom of the lowest horizontal strue	ctural member (V Zones	only)	3150 0	X feet me	eters
d) Attached garage (top of slab)			N/A	X feet me	eters
 e) Lowest elevation of machinery or eq (Describe type of equipment and loc 	quipment servicing the b cation in Comments)	uilding	3151.6	X feet me	eters
f) Lowest adjacent (finished) grade ne	ext to building (LAG)		<u>3148</u> . <u>3</u>	X feet me	eters
g) Highest adjacent (finished) grade ne			3148.9	X feet me	eters
 h) Lowest adjacent grade at lowest ele structural support 	evation of deck or stairs,	including	3148. 4	X feet me	eters
SECTION D - S	URVEYOR, ENGINEE	R, OR ARCHITE	ECT CERTIFI	CATION	
This certification is to be signed and sealed I certify that the information on this Certifical statement may be punishable by fine or imp Were latitude and longitude in Section A pro-	te represents my best ei risonment under 18 U.S	forts to interpret t Code, Section 1	he data availa 001.	law to certify elevation inf ble. I understand that any	false
Certifier's Name CLINT GILLESPIE	License I 50106	,		C AND AND	*
Title REGISTERED LAND SURVEYOR				Sturright S	
Company Name HERITAGE LAND SURVEYING AND ENGI	NEERING			GULLESPIE	OR
Address PO BOX 3270				ARIZONA, U.S.P.	
City CAMP VERDE	State AZ	ZIP ~ 863	Code 22	Expires 9.30.18	
Signature Clint Gillespie Digitally signed b	Date y Clint Gillespie 01/26/20		ephone 3) 567-9170		
Copy all pages of this Elevation Certificate and	all attachments for (1) c	ommunity official,	(2) insurance a	agent/company, and (3) buil	ding owner.
Comments (including type of equipment and RESIDENCE IS A MANUFACTURED HOME SKIRTING FASTENED AROUND ENTIRE S RESIDENCE ALSO HAS A SITE BUILT, DE 3148.35 FEET AND 552 SQ. FT. LOWEST MACHINERY WAS AN APS METE	E PLACE ON SUPPORT STRUCTURE. TACHED GARAGE (SL	S, ABOVE GROU AB ON GRADE) \	WITH A FINIS	HED FLOOR ELEVATION	OF

ELEVATION CERTIFICATE				DMB No. 1660-0008 Expiration Date: November 30, 2018
IMPORTANT: In these spaces, copy the	FOR INSURANCE COMPANY USE			
Building Street Address (including Apt., U 2994 S. HILLTOP DRIVE				Policy Number:
City CAMP VERDE	State AZ	ZIP Code		Company NAIC Number
SECTION E – B	UILDING ELEVATION INF			REQUIRED)
	FOR ZONE AO AND ZO		,	
For Zones AO and A (without BFE), comp complete Sections A, B,and C. For Items enter meters.				
 E1. Provide elevation information for the the highest adjacent grade (HAG) an a) Top of bottom floor (including bas crawlspace, or enclosure) is 	d the lowest adjacent grade		w whether t	the elevation is above or below
 b) Top of bottom floor (including bas crawlspace, or enclosure) is 	ement,		meters	above or below the LAG.
E2. For Building Diagrams 6–9 with perm				
the next higher floor (elevation C2.b the diagrams) of the building is	in		meters	above or below the HAG.
E3. Attached garage (top of slab) is		feet	meters	above or below the HAG.
E4. Top of platform of machinery and/or servicing the building is	equipment	feet	meters	above or below the HAG.
E5. Zone AO only: If no flood depth numl floodplain management ordinance?				ordance with the community's artify this information in Section G.
SECTION F - PRO	OPERTY OWNER (OR OWN	ER'S REPRESENTA	TIVE) CER	TIFICATION
The property owner or owner's authorized community-issued BFE) or Zone AO must	I representative who comple t sign here. The statements i	tes Sections A, B, and n Sections A, B, and E	E for Zone E are corre	e A (without a FEMA-issued or ct to the best of my knowledge.
Property Owner or Owner's Authorized Re	epresentative's Name			
Address		City	State	e ZIP Code
Signature Sign Here		Date	Tele	phone
Comments				
				Check here if attachments.

ELEVATION CERTIFICATE	OMB No. 1660-0008 Expiration Date: November 30, 2018	
IMPORTANT: In these spaces, copy the corre	FOR INSURANCE COMPANY USE	
Building Street Address (including Apt., Unit, St 2994 S. HILLTOP DRIVE		
City CAMP VERDE	Company NAIC Number	
SECTIO	ON G - COMMUNITY INFORMATION (OPTIC	
The local official who is authorized by law or or Sections A, B, C (or E), and G of this Elevation used in Items G8–G10. In Puerto Rico only, en	dinance to administer the community's floodpl Certificate. Complete the applicable item(s) a	lain management ordinance can complete
G1. The information in Section C was taken engineer, or architect who is authoriz data in the Comments area below.)	en from other documentation that has been sided by law to certify elevation information. (Ind	gned and sealed by a licensed surveyor, icate the source and date of the elevation
G2. A community official completed Section or Zone AO.	on E for a building located in Zone A (without	a FEMA-issued or community-issued BFE)
G3. The following information (Items G4–	G10) is provided for community floodplain ma	nagement purposes.
G4. Permit Number	G5. Date Permit Issued	G6. Date Certificate of Compliance/Occupancy Issued
G7. This permit has been issued for:] New Construction 🗌 Substantial Improvem	ent
G8. Elevation of as-built lowest floor (including of the building:	basement) [feet meters Datum
G9. BFE or (in Zone AO) depth of flooding at t	he building site:	feet meters Datum
G10. Community's design flood elevation:	[feet meters Datum
Local Official's Name	Title	
Community Name	Telephone	
Signature Sign Here	Date	
Comments (including type of equipment and loc	ation, per C2(e), if applicable)	
		Check here if attachments.

Form Page 4 of 6

ELEVATION CERTIFICATE

BUILDING PHOTOGRAPHS

See Instructions for Item A6.

OMB No. 1660-0008 Expiration Date: November 30, 2018

IMPORTANT: In these spaces, copy	FOR INSURANCE COMPANY USE			
Building Street Address (including Ap 2994 S. HILLTOP DRIVE	t., Unit, Suite, and/or Bldg. N	o.) or P.C	. Route and Box No.	Policy Number:
City CAMP VERDE	State AZ	~	ZIP Code 86322	Company NAIC Number

If using the Elevation Certificate to obtain NFIP flood insurance, affix at least 2 building photographs below according to the instructions for Item A6. Identify all photographs with date taken; "Front View" and "Rear View"; and, if required, "Right Side View" and "Left Side View." When applicable, photographs must show the foundation with representative examples of the flood openings or vents, as indicated in Section A8. If submitting more photographs than will fit on this page, use the Continuation Page.




Photo One Caption SOUTH AND EAST SIDE OF HOME




Photo Two Caption SOUTH AND WEST SIDE OF HOME

ELEVATION CERTIFICATE

BUILDING PHOTOGRAPHS

Continuation Page

OMB No. 1660-0008 Expiration Date: November 30, 2018

IMPORTANT: In these spaces, cop	FOR INSURANCE COMPANY USE			
Building Street Address (including A 2994 S. HILLTOP DRIVE	pt., Unit, Suite, and/or Bldg. N	o.) or P.C	. Route and Box No.	Policy Number:
City CAMP VERDE	State AZ	~	ZIP Code 86322	Company NAIC Number

If submitting more photographs than will fit on the preceding page, affix the additional photographs below. Identify all photographs with: date taken; "Front View" and "Rear View"; and, if required, "Right Side View" and "Left Side View." When applicable, photographs must show the foundation with representative examples of the flood openings or vents, as indicated in Section A8.




Photo One Caption NORTH AND EAST SIDE OF HOME




Photo Two Caption DETACHED GARAGE