U.S. DEPARTMENT OF HOMELAND SECURITY Federal Emergency Management Agency National Flood Insurance Program

OMB No. 1660-0008 Expiration Date: November 30, 2022

ELEVATION CERTIFICATE For Insurance Purposes only

Important: Follow the instructions on pages 1-9.

Copy all pages of this Elevation Certificate and all attachments for (1) community official, (2) insurance agent/company, and (3) building owner.

				FOR INSUF	ANCE COMPANY USE		
A1. Building Owner's Name RODNEY PROPER					Policy Num	ber:	
 A2. Building Street Address (including Apt., Unit, Suite, and/or Bldg. No.) or P.O. Route and Box No. 86 S. Montezuma Castle Hwy 				Company N	AIC Number:		
City CAMP VERDE						ZIP Code 86322	
A3. Property Descr APN:404-28-003R	iption (Lot a	nd Block Numbers, Ta	x Parcel	Number, Leg	al Description, et	C.)	
A4. Building Use (e	.g., Resider	itial, Non-Residential,	Addition,	Accessory, e	etc.) Non-Resid	dential	
A5. Latitude/Longitude: Lat. 34°34'04.8"N Long. 111°51'17.4"W Horizontal Datum:				I Datum: 🔲 NAD 1	927 🗙 NAD 1983		
A6. Attach at least 2	2 photograp	hs of the building if the	Certific	ate is being u	sed to obtain floor	d insurance.	
A7. Building Diagra	m Number	6					
A8. For a building w	vith a crawls	pace or enclosure(s):					
a) Square foota	age of crawl	space or enclosure(s)			501 sq ft		
b) Number of p	ermanent flo	ood openings in the cra	awlspace	e or enclosure	e(s) within 1.0 foot	above adjacent gra	ade <u>1</u>
c) Total net are	a of flood op	penings in A8.b		240 sq in			
d) Engineered	flood openir	ngs? 🗌 Yes 🗶 N	10				
A9. For a building w	ith an attach	ned garage:					
a) Square footage of attached garageN/A sq ft							
b) Number of permanent flood openings in the attached garage within 1.0 foot above adjacent grade N/A							
c) Total net area of flood openings in A9.b N/A sq in							
d) Engineered flood openings? Yes X No							
	SE	CTION B - FLOOD I	NSURA	NCE RATE	MAP (FIRM) INF	ORMATION	1
B1. NFIP Community Name & Community Number Town of Camp Verde #040131			B2. County Name Yavapai, Independent City			B3. State Arizona	
				-		1	
B4. Map/Panel Number	B5. Suffix	B6. FIRM Index Date	Effe	RM Panel ective/ vised Date	B8. Flood Zone(s)	B9. Base Flood E (Zone AO, use	levation(s) e Base Flood Depth)
04025C2178	Н	08-24-2021	10-16-2	2015	AE	3097.8	
B10. Indicate the source of the Base Flood Elevation (BFE) data or base flood depth entered in Item B9:							
B11. Indicate elevation datum used for BFE in Item B9: 🗌 NGVD 1929 🕱 NAVD 1988 🗌 Other/Source:							
B12. Is the building located in a Coastal Barrier Resources System (CBRS) area or Otherwise Protected Area (OPA)? 🗌 Yes 🕱 No							
Designation D	ate:		CBRS				
EEMA Farm 000 0.00	(40/40)				-111		
FEMA Form 086-0-33	(12/19)	R	eplaces	all previous e	aitions.		Form Page 1 of 6

ELEVATION CERTIFICATE			OMB No. 1660 Expiration Date	-0008 :: November 30, 2022	
IMPORTANT: In these spaces, copy the corresponding information from Section A.				FOR INSURANCE COMPANY USE	
Building Street Address (including Apt., U 86 S. Montezuma Castle Hwy	nit, Suite, and/or Bldg. No.) or P	O. Route and Box No.	Policy Number		
CityStateZIP CodeCAMP VERDEArizona86322			Company NAI	C Number	
SECTION C -	BUILDING ELEVATION INFO	ORMATION (SURVEY	REQUIRED)		
 C1. Building elevations are based on: *A new Elevation Certificate will be readered by the second seco	required when construction of th H, A (with BFE), VE, V1–V30, V ording to the building diagram sp	(with BFE), AR, AR/A, A	R/AE, AR/A1–A30		
Indicate elevation datum used for th	e elevations in items a) through	h) below.		-	
□ NGVD 1929 🗙 NAVD 1					
Datum used for building elevations r	nust be the same as that used r	for the BFE.	Check the r	measurement used.	
a) Top of bottom floor (including ba	sement, crawlspace, or enclosu	ire floor)	3095.5 🗙 fee		
b) Top of the next higher floor			3097.2 🔀 fee	t 🔲 meters	
c) Bottom of the lowest horizontal s	structural member (V Zones only	/)	N/A 🗌 fee	t 🗌 meters	
d) Attached garage (top of slab)			N/A 🗌 fee	t 🔲 meters	
 e) Lowest elevation of machinery o (Describe type of equipment and 	r equipment servicing the buildin I location in Comments)	ng	3098.2 🗙 fee	t 🔲 meters	
f) Lowest adjacent (finished) grade	e next to building (LAG)		3095.4 🗙 fee	t 🗌 meters	
g) Highest adjacent (finished) grade	e next to building (HAG)		3097.8 🗙 fee	t 🔲 meters	
 h) Lowest adjacent grade at lowest structural support 	elevation of deck or stairs, inclu	uding	N/A 🗌 fee	t 🔲 meters	
SECTION D	- SURVEYOR, ENGINEER, C	OR ARCHITECT CERTI	IFICATION		
This certification is to be signed and sea I certify that the information on this Certi statement may be punishable by fine or	ficate represents my best efforts imprisonment under 18 U.S. Co	s to interpret the data ava de, Section 1001.	ilable. I understan	d that any false	
Were latitude and longitude in Section A	provided by a licensed land sur	veyor? 🖄 Yes 🗌 No	X Check h	ere if attachments.	
Certifier's Name	License Num	ber			
Shane M. Nauert	RLS 48860			LAND S	
Title Registered Professional Land Surveyor				IFICATE P	
Company Name Heritage Land Survey & Mapping Inc.				48860 · · · · · · · · · · · · · · · · · · ·	
Address 738 S. Parks Drive		÷		Here 27	
City Camp Verde	State Arizona	ZIP Code 86322	Expire	ONA. U.S.	
Signature	Date 02-11-2022	Telephone (928) 567-9170	Ext.		
Copy all pages of this Elevation Certificate	and all attachments for (1) comm	nunity official, (2) insurance	e agent/company,	and (3) building owner.	
Comments (including type of equipment a Lowest Machinery is the Electric Meter no		able)			
Bottom of lowest Horizontal Structural M	lember Elevation=3096.2' feet				

ELEVATION CERTIFICATE			OMB No. 1660-0008 Expiration Date: November 30, 2022	
IMPORTANT: In these spaces, copy the corresp	onding information	from Section A.	FOR INSURANCE COMPANY USE	
Building Street Address (including Apt., Unit, Suite 86 S. Montezuma Castle Hwy	, and/or Bldg. No.) or	P.O. Route and Box No.	Policy Number:	
City CAMP VERDE	State Arizona	ZIP Code 86322	Company NAIC Number	
			OT REQUIRED)	
FOR ZONE AO AND ZONE A (WITHOUT BFE) For Zones AO and A (without BFE), complete Items E1–E5. If the Certificate is intended to support a LOMA or LOMR-F request, complete Sections A, B, and C. For Items E1–E4, use natural grade, if available. Check the measurement used. In Puerto Rico only,				
 enter meters. E1. Provide elevation information for the following and check the appropriate boxes to show whether the elevation is above or below the highest adjacent grade (HAG) and the lowest adjacent grade (LAG). 				
a) Top of bottom floor (including basement, crawlspace, or enclosure) is		, 	eters 🔲 above or 🗌 below the HAG.	
 b) Top of bottom floor (including basement, crawlspace, or enclosure) is 		feet 🗌 me	eters above or below the LAG.	
E2. For Building Diagrams 6–9 with permanent flo the next higher floor (elevation C2.b in	od openings provided			
the diagrams) of the building is E3. Attached garage (top of slab) is			eters above or below the HAG.	
E4. Top of platform of machinery and/or equipmer	nt			
servicing the building is E5. Zone AO only: If no flood depth number is ava			accordance with the community's	
floodplain management ordinance? Yes			ust certify this information in Section G.	
SECTION F – PROPERTY	OWNER (OR OWNE	R'S REPRESENTATIVE)	CERTIFICATION	
The property owner or owner's authorized represent community-issued BFE) or Zone AO must sign her	ntative who complete e. The statements in	s Sections A, B, and E for Sections A, B, and E are	^r Zone A (without a FEMA-issued or correct to the best of my knowledge.	
Property Owner or Owner's Authorized Representa	itive's Name			
Address	(City	State ZIP Code	
Signature		Date	Telephone	
Comments				
			Check here if attachments.	

ELEVATION CERTIFICATE			OMB No. 1660-0008 Expiration Date: November 30, 2022
IMPORTANT: In these spaces, copy the corre	esponding inform	ation from Section A.	FOR INSURANCE COMPANY USE
Building Street Address (including Apt., Unit, Su 86 S. Montezuma Castle Hwy	uite, and/or Bldg. N	lo.) or P.O. Route and Bo	
City CAMP VERDE	State Arizona	ZIP Code 86322	Company NAIC Number
SECTIO	N G – COMMUNI	TY INFORMATION (OPT	IONAL)
The local official who is authorized by law or or Sections A, B, C (or E), and G of this Elevation used in Items G8–G10. In Puerto Rico only, en	Certificate. Comp	ster the community's flood lete the applicable item(s	Iplain management ordinance can complete and sign below. Check the measurement
			signed and sealed by a licensed surveyor, ndicate the source and date of the elevation
G2. A community official completed Section or Zone AO.	on E for a building	located in Zone A (witho	ut a FEMA-issued or community-issued BFE)
G3. The following information (Items G4–	G10) is provided f	or community floodplain r	nanagement purposes.
G4. Permit Number	G5. Date Permit	Issued	G6. Date Certificate of Compliance/Occupancy Issued
G7. This permit has been issued for:] New Constructio	n 🗌 Substantial Improve	ement
G8. Elevation of as-built lowest floor (including of the building:	g basement)		☐ feet
G9. BFE or (in Zone AO) depth of flooding at t	he building site:		☐ feet ☐ meters Datum
G10. Community's design flood elevation:	-		☐ feet
Local Official's Name		Title	
Community Name		Telephone	
Signature		Date	
Comments (including type of equipment and loc	cation, per C2(e), i	f applicable)	
			_
	5		Check here if attachments.

ELEVATION CERTIFICATE

BUILDING PHOTOGRAPHS

See Instructions for Item A6.

OMB No. 1660-0008 Expiration Date: November 30, 2022

IMPORTANT: In these spaces, copy the corresponding information from Section A.			
Building Street Address (including Apt., Unit, Suite, and/or Bldg. No.) or P.O. Route and Box No.			
State	ZIP Code	Company NAIC Number	
Arizona	86322		
•	Jnit, Suite, and/or Bldg. No.) State	Init, Suite, and/or Bldg. No.) or P.O. Route and Box No. State ZIP Code	

If using the Elevation Certificate to obtain NFIP flood insurance, affix at least 2 building photographs below according to the instructions for Item A6. Identify all photographs with date taken; "Front View" and "Rear View"; and, if required, "Right Side View" and "Left Side View." When applicable, photographs must show the foundation with representative examples of the flood openings or vents, as indicated in Section A8. If submitting more photographs than will fit on this page, use the Continuation Page.





Photo One Caption NORTH FACE Clear Photo One



FEMA Form 086-0-33 (12/19)

Replaces all previous editions.

Form Page 5 of 6

ELEVATION CERTIFICATE

BUILDING PHOTOGRAPHS Continuation Page

OMB No. 1660-0008 Expiration Date: November 30, 2022

		•	
IMPORTANT: In these spaces, copy the	FOR INSURANCE COMPANY USE		
Building Street Address (including Apt., Unit, Suite, and/or Bldg. No.) or P.O. Route and Box No. 86 S. Montezuma Castle Hwy			Policy Number:
City CAMP VERDE	State Arizona	ZIP Code 86322	Company NAIC Number

If submitting more photographs than will fit on the preceding page, affix the additional photographs below. Identify all photographs with: date taken; "Front View" and "Rear View"; and, if required, "Right Side View" and "Left Side View." When applicable, photographs must show the foundation with representative examples of the flood openings or vents, as indicated in Section A8.





Photo Three Caption SOUTH FACE

Clear Photo Three



FEMA Form 086-0-33 (12/19)

Replaces all previous editions.

Form Page 6 of 6