# U.S. DEPARTMENT OF HOMELAND SECURITY Federal Emergency Management Agency National Flood Insurance Program

OMB No. 1660-0008
Expiration Date: November 30, 2022

# **ELEVATION CERTIFICATE**

Important: Follow the instructions on pages 1-9.

Copy all pages of this Elevation Certificate and all attachments for	(1	) community offici	ial. (	(2) insurance agent/company, and (3) building owner
--	----	--------------------	--------	---

	SECTION A - PROPERT					
A1. Building Owner's Nam		FOR INSURANCE COMPANY USE Policy Number:				
Bassous John P. & Marry I						
A2. Building Street Addres Box No. 153 S. Soldier Dr.	Company N	IAIC Number:				
City			State		ZIP Code	
Camp Verde			Arizona		86322	
A3. Property Description ( 404-30-190	ot and Block Numbers, T	ax Parce	l Number, Leg	gal Description, etc	<b>c.</b> )	
A4. Building Use (e.g., Re	sidential, Non-Residential,	Addition	, Accessory, e	etc.) Residentia	al	
A5. Latitude/Longitude: L	at. 34°34'2.6"N	Long. 1	11°50'56''W	Horizonta	Datum: 🗍 NAD 1	1927 🛛 NAD 1983
A6. Attach at least 2 photo	graphs of the building if th					
A7. Building Diagram Num						
A8. For a building with a c						
-	crawlspace or enclosure(s)			N/A sq ft		
do tita durinya	ent flood openings in the c				above adjacent ar	ada N/A
c) Total net area of flo		awispaci	N/A sq ir		above aujacent gra	
d) Engineered flood o		No				
A9. For a building with an a						
a) Square footage of a	ttached garage		N/A sq ft			
b) Number of permane	ent flood openings in the a	ttached g	arage within	1.0 foot above adj	acent grade N/A	
c) Total net area of flo	od openings in A9.b		N/A sq	in		
d) Engineered flood o	enings? 🏾 Yes 🖂 I	No				
	SECTION B – FLOOD	INSURA	NCE RATE	MAP (FIRM) INF	ORMATION	
B1. NFIP Community Nam	,		B2. County			B3. State
Town of Camp Verde #040	131		Yavapai, Ind	dependent City		Arizona
B4. Map/Panel B5. Su Number	ffix B6. FIRM Index Date	Effe	RM Panel ective/ vised Date	B8. Flood Zone(s)	B9. Base Flood E (Zone AO, us	Elevation(s) e Base Flood Depth)
04025C2178 H	12-17-2020	10-16-2		AE	3090.3	
B10. Indicate the source of the Base Flood Elevation (BFE) data or base flood depth entered in Item B9:						
B11. Indicate elevation datum used for BFE in Item B9: 🗌 NGVD 1929 🔀 NAVD 1988 🔲 Other/Source:						
B12. Is the building located in a Coastal Barrier Resources System (CBRS) area or Otherwise Protected Area (OPA)? 🗌 Yes 🔀 No						
Designation Date:						
FEMA Form 086-0-33 (12/19	F	Replaces	all previous e	ditions.		Form Page 1 of 6

ELEVATION CERTIFICATE					OMB No. 1660-0008 Expiration Date: November 30, 2022		
IMPORTANT: In these spaces, copy the corresponding information from Section A.					FOR INSURANCE COMPANY USE		
Building Street Address (including Apt., Unit, Suite, and/or Bldg. No.) or P.O. Route and Box No. 153 S. Soldier Dr.					Policy Number:		
City	State	ZIP	Code	Compa	any NAIC I	Number	
Camp Verde	22						
SECTION C – BUILDING	GELEVATION IN	NFORMAT	ION (SURVEY F	EQUIRE	ED)		
*A new Elevation Certificate will be required wh C2. Elevations – Zones A1–A30, AE, AH, A (with B	FE), VE, V1–V30	f the buildir . V (with Bf	E). AR. AR/A. AF	R/AE AR	 /A1A30A	hed Construction	
Complete Items C2.a–h below according to the Benchmark Utilized: <u>121</u>			n Item A7. In Puer 3097.33 NAVD 88		only, enter	meters.	
Indicate elevation datum used for the elevation	s in items a) throu	igh h) belov	w.				
🗌 NGVD 1929 🔀 NAVD 1988 🗍 Of							
Datum used for building elevations must be the	same as that use	ed for the B	FE.	Ch	ack the me	easurement used.	
a) Top of bottom floor (including basement, cra	awlspace, or enclo	osure floor)		3086.4	X feet	meters	
b) Top of the next higher floor				N/A	⊠ feet	meters	
c) Bottom of the lowest horizontal structural me	amber (V Zones o			N/A	X feet	meters	
d) Attached garage (top of slab)		niny)		N/A	icet ⊠ feet	meters	
<ul> <li>e) Lowest elevation of machinery or equipmen (Describe type of equipment and location in</li> </ul>	t servicing the bui Comments)	ilding		3086.4	⊠ feet	meters	
f) Lowest adjacent (finished) grade next to bui				3085.0	× feet	 meters	
g) Highest adjacent (finished) grade next to bu				3085.3	⊠ feet	meters	
h) Lowest adjacent grade at lowest elevation o	•	oludina					
structural support	rueek or stairs, ir	iciualing		N/A	🗙 feet	meters	
SECTION D – SURVEY	OR, ENGINEER	R, OR ARC	HITECT CERTIF	ICATIO	N		
This certification is to be signed and sealed by a land surveyor, engineer, or architect authorized by law to certify elevation information. I certify that the information on this Certificate represents my best efforts to interpret the data available. I understand that any false statement may be punishable by fine or imprisonment under 18 U.S. Code, Section 1001.							
Were latitude and longitude in Section A provided by	a licensed land	surveyor?	🛛 Yes 🗌 No	$\mathbf{X}$	Check here	e if attachments.	
Certifier's Name Dugan Lee McDonald	License Nu	umber			0	/	
	26925				EED L	ANDS	
President					GATIFI	CATE	
Company Name				-	20	925 e lig	
Heritage Land survey & Mapping Inc.						GANL,	
Address 738 S. Parks Dr.		0		$\neg$	Sale Sign	ese	
City Camp Verde	State Arizona		ZIP Code 86322		Expires	A. U.S. 3/31/23	
Signature	Date 03-26-202	1	Telephone (928) 567-9170	Ext.			
Copy all pages of this Elevation Certificate and all attac				agent/co	mnany an	d (3) building owner	
Comments (including type of equipment and location C2E is a hot water at finished floor level. Located ins	, per C2(e), if app						

ELEVATION CERTIFICATE	OMB No. 1660-0008 Expiration Date: November 30, 2022						
IMPORTANT: In these spaces, copy the correspon	FOR INSURANCE COMPANY USE						
Building Street Address (including Apt., Unit, Suite, ar 153 S. Soldier Dr.	nd/or Bldg. No.) or P.	O. Route and Box No.	Policy Number:				
City Camp Verde	State Arizona	ZIP Code 86322	Company NAIC Number				
SECTION E – BUILDING E FOR ZON	LEVATION INFOR	MATION (SURVEY NOT A (WITHOUT BFE)	REQUIRED)				
For Zones AO and A (without BFE), complete Items E complete Sections A, B,and C. For Items E1–E4, use enter meters.	1–E5. If the Certifica natural grade, if ava	te is intended to support a ilable. Check the measure	a LOMA or LOMR-F request, ment used. In Puerto Rico only,				
<ul> <li>E1. Provide elevation information for the following any the highest adjacent grade (HAG) and the lowest</li> <li>a) Top of bottom floor (including basement,</li> </ul>	d check the appropri adjacent grade (LA0	ate boxes to show whethe 3).	r the elevation is above or below				
crawlspace, or enclosure) is b) Top of bottom floor (including basement,							
crawlspace, or enclosure) is			Pro				
E2. For Building Diagrams 6–9 with permanent flood the next higher floor (elevation C2.b in the diagrams) of the building is	openings provided in	Section A Items 8 and/or					
E3. Attached garage (top of slab) is		[] feet [] meter					
E4. Top of platform of machinery and/or equipment servicing the building is		feet 🗌 meter	s 🔲 above or 🗌 below the HAG.				
E5. Zone AO only: If no flood depth number is available, is the top of the bottom floor elevated in accordance with the community's floodplain management ordinance? Yes No Unknown. The local official must certify this information in Section G.							
SECTION F - PROPERTY OW	/NER (OR OWNER'S	S REPRESENTATIVE) C	ERTIFICATION				
The property owner or owner's authorized representative who completes Sections A, B, and E for Zone A (without a FEMA-issued or community-issued BFE) or Zone AO must sign here. The statements in Sections A, B, and E are correct to the best of my knowledge.							
Property Owner or Owner's Authorized Representative	e's Name						
Address	Cit	y St	ate ZIP Code				
Signature	Da	te Te	lephone				
Comments							
4							
			Check here if attachments.				

Form Page 3 of 6

ELEVATION CERTIFICATE	OMB No. 1660-0008 Expiration Date: November 30, 2022		
IMPORTANT: In these spaces, copy the corre	FOR INSURANCE COMPANY USE		
Building Street Address (including Apt., Unit, Su 153 S. Soldier Dr.			
City Camp Verde	State Arizona	ZIP Code 86322	Company NAIC Number
SECTIO	N G - COMMUNITY INFOR		IAL)
The local official who is authorized by law or ord Sections A, B, C (or E), and G of this Elevation used in Items G8–G10. In Puerto Rico only, ent	Certificate. Complete the ap ter meters.	oplicable item(s) and	d sign below. Check the measurement
engineer, or architect who is authorize data in the Comments area below.)	ed by law to certify elevatior	n information. (Indica	ned and sealed by a licensed surveyor, ate the source and date of the elevation
G2. A community official completed Section or Zone AO.	on E for a building located ir	ז Zone A (without a	FEMA-issued or community-issued BFE)
G3. The following information (Items G4–0	G10) is provided for commu	nity floodplain mana	agement purposes.
G4. Permit Number	G5. Date Permit Issued		G6. Date Certificate of Compliance/Occupancy Issued
G7. This permit has been issued for:	] New Construction 🗌 Sub	stantial Improveme	nt
G8. Elevation of as-built lowest floor (including of the building:	J basement)	□	] feet 🔲 meters Datum
G9. BFE or (in Zone AO) depth of flooding at the	he building site:	□	] feet 🔲 meters Datum
G10. Community's design flood elevation:		□	] feet 🔲 meters Datum
Local Official's Name	Title	Э	
Community Name	Tele	ephone	
Signature	Dat	e	
Comments (including type of equipment and loc	ation, per C2(e), if applicabl	e)	
			,
			Check here if attachments.

#### **ELEVATION CERTIFICATE**

## **BUILDING PHOTOGRAPHS**

See Instructions for Item A6.

OMB No. 1660-0008 Expiration Date: November 30, 2022

IMPORTANT: In these spaces, copy th	FOR INSURANCE COMPANY USE		
Building Street Address (including Apt., 153 S. Soldier Dr.	Policy Number:		
City Camp Verde	State Arizona	ZIP Code 86322	Company NAIC Number

If using the Elevation Certificate to obtain NFIP flood insurance, affix at least 2 building photographs below according to the instructions for Item A6. Identify all photographs with date taken; "Front View" and "Rear View"; and, if required, "Right Side View" and "Left Side View." When applicable, photographs must show the foundation with representative examples of the flood openings or vents, as indicated in Section A8. If submitting more photographs than will fit on this page, use the Continuation Page.




Photo One Caption Front of home looking North

Clear Photo One



Photo Two Caption Front of home looking South

FEMA Form 086-0-33 (12/19)

Replaces all previous editions.

Clear Photo Two

### **ELEVATION CERTIFICATE**

#### **BUILDING PHOTOGRAPHS**

**Continuation Page** 

OMB No. 1660-0008 Expiration Date: November 30, 2022

IMPORTANT: In these spaces, copy t	FOR INSURANCE COMPANY USE		
Building Street Address (including Apt., 153 S. Soldier Dr.	o. Policy Number:		
City Camp Verde	State Arizona	ZIP Code 86322	Company NAIC Number

If submitting more photographs than will fit on the preceding page, affix the additional photographs below. Identify all photographs with: date taken; "Front View" and "Rear View"; and, if required, "Right Side View" and "Left Side View." When applicable, photographs must show the foundation with representative examples of the flood openings or vents, as indicated in Section A8.




Photo Three Caption Rear of home looking South

**Clear Photo Three** 




Photo Four Caption trear of home looking North

FEMA Form 086-0-33 (12/19)

Replaces all previous editions.

Clear Photo Four

Form Page 6 of 6