ELEVATION CERTIFICATE

Important: Follow the instructions on pages 1–9.

Copy all pages of this Elevation Certificate and all attachments for (1) community official, (2) insurance agent/company, and (3) building owner.

	SECT	ION A - PROPERTY I	NFOR	MATION		FOR INSUF	ANCE COMPANY USE
A1. Building Owner's Name					Policy Num	ber:	
Herald David A & Paula C RS							
 A2. Building Street Address (including Apt., Unit, Suite, and/or Bldg. No.) or P.O. Route and Box No. 500 N Rio Arriba 							AIC Number:
				State		ZIP Code	
City State ZIP Code Cottonwood 86326							
A3. Property Description (Lot and Block Numbers, Tax Parcel Number, Legal Description, etc.) 406-45-119Q							
A4. Building Use (e	.g., Resident	ial, Non-Residential, A	ddition,	Accessory, etc.)	RESIDENTIAL		S
A5. Latitude/Longit	ude: Lat. <u>34</u>	° 44' 37.24" N L	.ong. <u>1</u>	12° 0' 7.21''W	Horizontal Datur	n: 🗌 NAD 1	927 🗶 NAD 1983
A6. Attach at least	2 photograph	s of the building if the	Certific	ate is being used to	obtain flood insur	ance.	
A7. Building Diagra	m Number	1B					
A8. For a building v	vith a crawlsp	ace or enclosure(s):					
a) Square foot	age of crawls	pace or enclosure(s)		NA sq ft			
b) Number of p	permanent flo	od openings in the crav	wlspace	e or enclosure(s) wi	ithin 1.0 foot above	e adjacent gr	ade <u>NA</u>
c) Total net are	ea of flood op	enings in A8.bNA	s	q in			
d) Engineered	flood opening	gs? 🗌 Yes 🗷 No)				
A9. For a building v	vith an attach	ed garage:					
a) Square foot	age of attach	ed garage700	:	sq ft			
b) Number of permanent flood openings in the attached garage within 1.0 foot above adjacent grade 6							
c) Total net are	c) Total net area of flood openings in A9.b 768 sq in						
d) Engineered			2				
			_				
	SE	CTION B - FLOOD IN	ISURA	NCE RATE MAP	(FIRM) INFORM	ATION	
B1. NFIP Communi	ty Name & Co	ommunity Number		B2. County Name			B3. State
Yavapai County, #0	040093			Yavapai, Unincor	porated Area		Arizona
B4. Map/Panel Number	B5. Suffix	B6. FIRM Index Date	Ef	IRM Panel ffective/ evised Date	B8. Flood Zone(s	(Zo	se Flood Elevation(s) ne AO, use Base od Depth)
040225c1757	н	02/15/2019	10/16	/2015	AE	3280.6	
B10. Indicate the source of the Base Flood Elevation (BFE) data or base flood depth entered in Item B9: □ FIS Profile X FIRM □ Community Determined □ Other/Source: B11. Indicate elevation datum used for BFE in Item B9: □ NGVD 1929 X NAVD 1988 □ Other/Source:							
B12. Is the building located in a Coastal Barrier Resources System (CBRS) area or Otherwise Protected Area (OPA)? 🗌 Yes 🕅 No							
Designation Date: CBRS OPA							
FEMA Form 086-0-33	(7/15)	Re	places	all previous edition	S.		Form Page 1 of 6

ELEVATION CERTIFICATE			OMB No. 1660-0008 Expiration Date: November 30, 2018			
IMPORTANT: In these spaces, copy the corresponding	FOR INSURANCE COMPANY USE					
Building Street Address (including Apt., Unit, Suite, and/o 500 N Rio Arriba			Policy Number:			
City Sta Cottonwood Aria		P Code 326	Company NAIC Number			
SECTION C – BUILDING EL	EVATION INFORM	ATION (SURVEY R	EQUIRED)			
C1. Building elevations are based on:	on Drawings* 🛛 Bu	uilding Under Constru	uction* 🛛 Finished Construction			
 *A new Elevation Certificate will be required when construction of the building is complete. C2. Elevations – Zones A1–A30, AE, AH, A (with BFE), VE, V1–V30, V (with BFE), AR, AR/A, AR/AE, AR/A1–A30, AR/AH, AR/AO. Complete Items C2.a–h below according to the building diagram specified in Item A7. In Puerto Rico only, enter meters. Benchmark Utilized: PID ET0095 Vertical Datum: 3316.78 NAVD 1988 						
Indicate elevation datum used for the elevations in i	items a) through h) be	low.				
□ NGVD 1929 NAVD 1988 □ Other/			······			
Datum used for building elevations must be the sam	ne as that used for the	BFE.	Check the measurement used.			
a) Top of bottom floor (including basement, crawls	pace, or enclosure floo	or) <u>3281</u> . <u>64</u>	X feet 🗌 meters			
b) Top of the next higher floor		<u> </u>	X feet 🗌 meters			
c) Bottom of the lowest horizontal structural member	er (V Zones only)	<u> </u>	X feet 🗌 meters			
d) Attached garage (top of slab)		3279.6	X feet 🗌 meters			
 e) Lowest elevation of machinery or equipment ser (Describe type of equipment and location in Con 	rvicing the building nments)	<u> </u>	🗙 feet 🗌 meters			
f) Lowest adjacent (finished) grade next to building	g (LAG)	<u> </u>	X feet 🗌 meters			
g) Highest adjacent (finished) grade next to building	g (HAG)	3279, 54	📃 🗙 feet 🗌 meters			
 h) Lowest adjacent grade at lowest elevation of deastructural support 	ck or stairs, including	<u> </u>	X feet 🗌 meters			
SECTION D – SURVEYOR	, ENGINEER, OR AF	RCHITECT CERTIF	ICATION			
This certification is to be signed and sealed by a land su I certify that the information on this Certificate represents statement may be punishable by fine or imprisonment un	s my best efforts to int	erpret the data availa	y law to certify elevation information. able. I understand that any false			
Were latitude and longitude in Section A provided by a li	icensed land surveyor	? 🛛 Yes 🗌 No	Check here if attachments.			
Certifier's Name CLINTON D GILLESPIE	License Number 50106		A SEPTAND ST			
Title REGISTERED LAND SURVEYOR	а.		2 50106 · JO			
Company Name HERITAGE LAND SURVEY						
Address 738 S PARKS DR			ARIZONA, U.S.N.			
City CAMP VERDE	State Arizona	ZIP Code 86322	Expires 9.30 . LOU			
Signature	Date	Telephone				
Copy all pages of this Elevation Certificate and all attachme	$-07 \cdot 2020$	(928) 567-91	agent/company, and (3) building owner			
Comments (including type of equipment and location, per C2(e), if applicable) LOWEST MACHINERY (C2e) IS A HOT WATER HEATER INSIDE THE GARAGE ON A RAISED PLATFORM WITH AN EVEVAITION OF 3281.89						
Garage Permanent opening's (6)8"x16"=768 sq in.		· ·				

.1

3

ELEVATION CERTIFICATE				OMB No. 166 Expiration Da	0-0008 te: November 30, 2018	
IMPORTANT: In these spaces, copy the corresponding information from Section A.					ANCE COMPANY USE	
Building Street Address (including Apt., Unit, Suite 500 N Rio Arriba			ox No.	Policy Number	er:	
City Cottonwood	State Arizona	ZIP Code 86326		Company NA	IC Number	
SECTION E – BUILDING	G ELEVATION INF	ORMATION (SUR NE A (WITHOUT I	VEY NOT BFE)	REQUIRED)		
For Zones AO and A (without BFE), complete Item complete Sections A, B,and C. For Items E1–E4, enter meters.	ns E1–E5. If the Cer use natural grade, if	tificate is intended to available. Check th	o support a e measurei	LOMA or LOM ment used. In	/IR-F request, Puerto Rico only,	
 E1. Provide elevation information for the following the highest adjacent grade (HAG) and the lov a) Top of bottom floor (including basement, 	and check the apply and check the apply vest adjacent grade	opriate boxes to sh (LAG).	ow whethe	r the elevation	is above or below	
crawlspace, or enclosure) is b) Top of bottom floor (including basement,		feet	meter	s 🗌 above	or Delow the HAG.	
crawlspace, or enclosure) is	<u>-</u>	feet			or below the LAG.	
E2. For Building Diagrams 6–9 with permanent flo the next higher floor (elevation C2.b in the diagrams) of the building is	ood openings provid	ed in Section A Item	_		$1-2$ of Instructions), or \Box below the HAG.	
E3. Attached garage (top of slab) is		[eet	t 🗌 meter	s 🗌 above	or below the HAG.	
E4. Top of platform of machinery and/or equipme servicing the building is	nt	feet	meter	s 🗌 above	or 🗌 below the HAG.	
E5. Zone AO only: If no flood depth number is available, is the top of the bottom floor elevated in accordance with the community's floodplain management ordinance? Yes No Unknown. The local official must certify this information in Section G.						
SECTION F – PROPERTY	OWNER (OR OWN	ER'S REPRESENT	ATIVE) CE	RTIFICATIO	4	
The property owner or owner's authorized represe community-issued BFE) or Zone AO must sign he	entative who comple re. The statements	tes Sections A, B, a n Sections A, B, an	nd E for Zo d E are cor	one A (without rect to the bes	a FEMA-issued or t of my knowledge.	
Property Owner or Owner's Authorized Represent	ative's Name					
Address		City		ate izona	ZIP Code	
Signature		Date	Te	lephone		
Comments						
				Chec	k here if attachments.	

e i

ELEVATION CERTIFICATE			OMB No. 1660-0008 Expiration Date: November 30, 2018			
IMPORTANT: In these spaces, copy the corre	FOR INSURANCE COMPANY USE					
Building Street Address (including Apt., Unit, Su						
500 N Rio Arriba						
City Cottonwood	Company NAIC Number					
SECTIO	N G – COMMUNITY	INFORMATION (OPTIO	DNAL)			
The local official who is authorized by law or ordinance to administer the community's floodplain management ordinance can complete Sections A, B, C (or E), and G of this Elevation Certificate. Complete the applicable item(s) and sign below. Check the measurement used in Items G8–G10. In Puerto Rico only, enter meters.						
G1. The information in Section C was take engineer, or architect who is authorize data in the Comments area below.)	engineer, or architect who is authorized by law to certify elevation information. (Indicate the source and date of the elevation					
G2. A community official completed Section or Zone AO.	on E for a building lo	cated in Zone A (without	a FEMA-issued or community-issued BFE)			
G3. The following information (Items G4–	G10) is provided for	community floodplain ma	anagement purposes.			
G4. Permit Number	G5. Date Permit Is	sued	G6. Date Certificate of Compliance/Occupancy Issued			
G7. This permit has been issued for:] New Construction	Substantial Improvem	nent			
G8. Elevation of as-built lowest floor (including of the building:	g basement)		☐ feet ☐ meters Datum			
G9. BFE or (in Zone AO) depth of flooding at t	the building site:	I	i feet i meters Datum			
G10. Community's design flood elevation:			☐ feet ☐ meters Datum			
Local Official's Name		Title				
Community Name		Telephone				
Signature		Date				
Comments (including type of equipment and location, per C2(e), if applicable)						
			Check here if attachments.			

, ``

BUILDING PHOTOGRAPHS

See Instructions for Item A6.

OMB No. 1660-0008 Expiration Date: November 30, 2018

ELEVATION CERTIFICATE	See Instruction	is for Item A6.	Expiration Date: November 30, 2018
IMPORTANT: In these spaces, copy the co	FOR INSURANCE COMPANY USE		
Building Street Address (including Apt., Unit, 500 N Rio Arriba	Policy Number:		
City	State	ZIP Code	Company NAIC Number
Cottonwood	Arizona	86326	

If using the Elevation Certificate to obtain NFIP flood insurance, affix at least 2 building photographs below according to the instructions for Item A6. Identify all photographs with date taken; "Front View" and "Rear View"; and, if required, "Right Side View" and "Left Side View." When applicable, photographs must show the foundation with representative examples of the flood openings or vents, as indicated in Section A8. If submitting more photographs than will fit on this page, use the Continuation Page.




Photo One Caption NORTH SIDE



Photo Two Caption EAST SIDE

FEMA Form 086-0-33 (7/15)

BUILDING PHOTOGRAPHS

OMB No. 1660-0008 Expiration Date: November 30, 2018

ELEVATION CERTIFICATE	Continuat	ion Page	Expiration Date: November 30, 2018
IMPORTANT: In these spaces, copy the cor	FOR INSURANCE COMPANY USE		
Building Street Address (including Apt., Unit, \$ 500 N Rio Arriba	Policy Number:		
City	State	ZIP Code	Company NAIC Number
Cottonwood	Arizona	86326	

If submitting more photographs than will fit on the preceding page, affix the additional photographs below. Identify all photographs with: date taken; "Front View" and "Rear View"; and, if required, "Right Side View" and "Left Side View." When applicable, photographs must show the foundation with representative examples of the flood openings or vents, as indicated in Section A8.




Photo One Caption SOUTH SIDE




Photo Two Caption WEST SIDE