OMB No. 1660-0008 Expiration Date: November 30, 2018

ELEVATION CERTIFICATE

Important: Follow the instructions on pages 1–9.

Сор	y all page	es of this	Elevation	Certificate an	d all attach	ments for	(1)	community	official.	(2)	insurance ad	ent/com	pany	and i	(3)	building	owne

	SEC	TION A - PROPERTY	INFOR	MATION	£		ANCE COMPANY USE		
A1. Building Owne PAUL AND ELEAN		_L				Policy Numb	ber:		
Box No.	20628 EAST CACTUS WREN								
City MAYER				State Arizona		ZIP Code 86333			
		nd Block Numbers, Ta AKES UNIT 8 BOOK				•			
A4. Building Use (e.g., Residential, Non-Residential, Addition, Accessory, etc.) RESIDENTIAL									
A5. Latitude/Longitude: Lat. 34°19'16.0"N Long. 112°06'03.5"W Horizontal Datum: 🔲 NAD 1927 🔀 NAD 1983									
A6. Attach at least	2 photograp	hs of the building if the	e Certific	ate is being ι	ised to obtain floo	d insurance.			
A7. Building Diagra	am Number	6							
A8. For a building	with a crawls	pace or enclosure(s):							
a) Square foot	age of crawl	space or enclosure(s)			447.00 sq ft				
b) Number of p	ermanent flo	ood openings in the cr	awlspace	e or enclosure	e(s) within 1.0 foot	above adjacent gra	ide <u>N/A</u>		
c) Total net an	ea of flood op	penings in A8.b		N/A sq ir	I				
d) Engineered	flood openir	igs? 🗌 Yes 🗵 N	lo						
A9. For a building v	vith an attach	ed garage:							
a) Square foot	age of attach	ed garage		N/A sq ft					
b) Number of p	ermanent flo	ood openings in the at	tached g	arage within	1.0 foot above adj	acent grade N/A			
c) Total net are	ea of flood op	penings in A9.b		N/A sq	in				
d) Engineered	flood openin	gs? 🗌 Yes 💢 N	10						
B1 NEIP Commun		Community Number	INSUKA	B2. County		ORMATION	B3. State		
	-			YAVAPAI	Name		Arizona		
B4. Map/Panel Number	B5. Suffix	B6. FIRM Index Date	Effe	RM Panel ective/ vised Date	B8. Flood Zone(s)	B9. Base Flood E (Zone AO, use	levation(s) e Base Flood Depth)		
04025C2878	Н	03-06-2018	03-02-2		AE	3660.0			
B10. Indicate the s	ource of the	Base Flood Elevation	(BFE) d	ata or base fl	ood depth entered	l in Item B9:			
🔲 FIS Profile	FIRM	Community Deter	mined [] Other/Sou	rce:				
B11. Indicate eleva	ation datum ı	used for BFE in Item B	89: 🔲 N	IGVD 1929	🔀 NAVD 1988	Other/Source:			
B12. Is the building	g located in a	a Coastal Barrier Resc	ources Sy	ystem (CBRS) area or Otherwis	se Protected Area (0	DPA)? 🗌 Yes 🔀 No		
	B12. Is the building located in a Coastal Barrier Resources System (CBRS) area or Otherwise Protected Area (OPA)? Yes X No Designation Date: CBRS OPA								

ELEVATION CERTIFICATE	OMB No. 1660-0008 Expiration Date: November 30, 2018						
IMPORTANT: In these spaces, copy the	FOR INSU	FOR INSURANCE COMPANY USE					
Building Street Address (including Apt., U 20628 EAST CACTUS WREN		····	Policy Num				
City MAYER	State Arizona	ZIP Code 86333	Company I	NAIC Number			
SECTION C -	- BUILDING ELEVATION IN	FORMATION (SURVEY	REQUIRED)				
 C1. Building elevations are based on: *A new Elevation Certificate will be C2. Elevations – Zones A1–A30, AE, A Complete Items C2.a–h below acc Benchmark Utilized: YCFCD RM 1 Indicate elevation datum used for the 	H, A (with BFE), VE, V1–V30, ording to the building diagram s 69 ELEV=3718.25 Vertica ne elevations in items a) throug	V (with BFE), AR, AR/A, A specified in Item A7. In Pu al Datum: <u>NAVD 1988</u>	R/AE, AR/A1-	-A30, AR/AH, AR/AO.			
☐ NGVD 1929 🔀 NAVD Datum used for building elevations		d for the BFE.					
 a) Top of bottom floor (including billing) b) Top of the next higher floor c) Bottom of the lowest horizontal d) Attached garage (top of slab) 	asement, crawlspace, or enclos	sure floor)					
 e) Lowest elevation of machinery (Describe type of equipment an 	or equipment servicing the build d location in Comments)	ding		feet meters			
f) Lowest adjacent (finished) grad	,		3659.1 🗙	feet 🔲 meters			
g) Highest adjacent (finished) grad	le next to building (HAG)		3659.8 🗙	feet 🔲 meters			
 h) Lowest adjacent grade at lowes structural support 	t elevation of deck or stairs, ind	cluding	3658.7 🗙	feet 🔲 meters			
SECTION	– SURVEYOR, ENGINEER,	, OR ARCHITECT CERT	IFICATION				
This certification is to be signed and set I certify that the information on this Cert statement may be punishable by fine or Were latitude and longitude in Section A	ificate represents my best effor imprisonment under 18 U.S. C	rts to interpret the data ava Code, Section 1001.	ailable. I under	ify elevation information. stand that any false eck here if attachments			
Certifier's Name	License Nu	· · · · · · · · · · · · · · · · · · ·					
THOMAS A. LIUZZO, RLS	33861			A TANK			
Title REGISTERED LAND SURVEYOR Company Name GRANITE BASIN ENGINEERING							
Address 1981 COMMERCE CENTER CIRCLE S	SUITE 2						
City PRESCOTT	State Arizona	ZIP Code 86301		EXP (2-30-20			
Signature	Date 4-2		Ext.				
Copy all pages of this Elevation Certificat Comments (including type of equipment LOWEST EQUIPMENT IS AIR CONDIT NOT APPEAR TO BE ENGINEERED A THERE ARE TWELVE OF THEM. THE	t and location, per C2(e), if app TIONER LOCATED AT THE NO ND ARE ALL IN EXCESS OF	olicable) ORTHWEST CORNER OF 1 FOOT ABOV E NATUR/	STUCTURE.	THE FLOOD VENTS DO			

ELEVATION CER					OMB No. 1660-0 Expiration Date:	0008 November 30, 2018
IMPORTANT: In these	spaces, copy the correspo	nding informatio	on from Sec	tion A.	FOR INSURAN	CE COMPANY USE
	s (including Apt., Unit, Suite, a	the second s			Policy Number:	
City		State		Code	Company NAIC	Number
MAYER		Arizona	863			
	SECTION E – BUILDING FOR ZO	ELEVATION INF			T REQUIRED)	
	vithout BFE), complete Items 8,and C. For Items E1–E4, us					
the highest adjace	nformation for the following a nt grade (HAG) and the lowe			kes to show wheth	er the elevation is	above or below
crawlspace, or			0.5	🔀 feet 🗌 met	ers 🔲 above or	⊠ below the HAG.
b) Top of bottom crawlspace, or	floor (including basement, enclosure) is		0.2	🗙 feet 🔲 met	ers 🛛 above or	below the LAG.
E2. For Building Diagr	ams 6–9 with permanent floo	d openings provid	led in Section	on A Items 8 and/	or 9 (see pages 1-	2 of Instructions),
the next higher flo the diagrams) of th		N/A	🗌 feet 🔲 met	_	below the HAG.	
E3. Attached garage (N/A	🗌 feet 🔲 met	ers 🗌 above or	below the HAG.	
E4. Top of platform of servicing the build	machinery and/or equipment		0.6	☐ feet ☐ met	ers 🗔 above or	X below the HAG.
-	o flood depth number is avail	able, is the top of	the bottom			
floodplain manage	ement ordinance? 🔲 Yes		nown. The	e local official mus	t certify this inform	ation in Section G.
	SECTION F - PROPERTY O	WNER (OR OW	NER'S REP	RESENTATIVE)	CERTIFICATION	
The property owner or community-issued BFE	owner's authorized represent i) or Zone AO must sign here	ative who comple . The statements	etes Section in Sections	s A, B, and E for Z A, B, and E are c	Zone A (without a l orrect to the best o	FEMA-issued or of my knowledge.
Property Owner or Ow	ner's Authorized Representat	ive's Name				
Address			City	:	State	ZIP Code
Signature			Date		Telephone	
Comments						
						· · · · · · · · · · · · · · · · · · ·
	· · · · ·					
	· · · · ·					
					Check	here if attachments.

ELEVATION CERTIFICATE				OMB No. 1660-0008 Expiration Date: November 30, 2018
IMPORTANT: In these spaces, copy the corre	esponding inform	nation from Se	ection A.	FOR INSURANCE COMPANY USE
Building Street Address (including Apt., Unit, St 20628 EAST CACTUS WREN	uite, and/or Bldg. I	No.) or P.O. Ro	oute and Box No	Policy Number:
City MAYER	State Arizona		² Code 333	Company NAIC Number
SECTIC	N G – COMMUN		TION (OPTION	AL)
The local official who is authorized by law or or Sections A, B, C (or E), and G of this Elevation used in Items G8–G10. In Puerto Rico only, en	Certificate. Comp	ister the comm blete the applic	unity's floodplair able item(s) and	n management ordinance can complete sign below. Check the measurement
G1. The information in Section C was tak engineer, or architect who is authoriz data in the Comments area below.)	en from other doc ed by law to certif	umentation that y elevation info	t has been sign rmation. (Indica	ed and sealed by a licensed surveyor, te the source and date of the elevation
G2. A community official completed Section or Zone AO.	ion E for a building	g located in Zo	ne A (without a I	FEMA-issued or community-issued BFE)
G3. The following information (Items G4–	-G10) is provided	for community	floodplain mana	gement purposes.
G4. Permit Number	G5. Date Permi	it Issued	C	66. Date Certificate of Compliance/Occupancy Issued
G7. This permit has been issued for:	New Construction	on 🗌 Substan	tial Improvemen	t
G8. Elevation of as-built lowest floor (including of the building:	g basement)		🛛	feet 🔲 meters Datum
G9. BFE or (in Zone AO) depth of flooding at	the building site:	. <u> </u>	□	feet 🔲 meters Datum
G10. Community's design flood elevation:			□	feet 🔲 meters Datum
Local Official's Name		Title		
Community Name		Teleph	one	
Signature		Date		
Comments (including type of equipment and lo	cation, per C2(e),	if applicable)	• •	
				Check here if attachments.

BUILDING PHOTOGRAPHS

ELEVATION CERTIFICATE

See Instructions for Item A6.

OMB No. 1660-0008 Expiration Date: November 30, 2018

IMPORTANT: In these spaces, copy the	FOR INSURANCE COMPANY USE		
Building Street Address (including Apt., Ur	Policy Number:		
20628 EAST CACTUS WREN			
City	State	ZIP Code	Company NAIC Number
MAYER	Arizona	86333	

If using the Elevation Certificate to obtain NFIP flood insurance, affix at least 2 building photographs below according to the instructions for Item A6. Identify all photographs with date taken; "Front View" and "Rear View"; and, if required, "Right Side View" and "Left Side View." When applicable, photographs must show the foundation with representative examples of the flood openings or vents, as indicated in Section A8. If submitting more photographs than will fit on this page, use the Continuation Page.




Photo One Caption LOOKING SOUTHWEST




Photo Two Caption LOOKING NORTHEASTERLY

Clear Photo One

ELEVATION CERTIFICATE

BUILDING PHOTOGRAPHS

Continuation Page

OMB No. 1660-0008 Expiration Date: November 30, 2018

IMPORTANT: In these spaces, copy the	FOR INSURANCE COMPANY USE		
Building Street Address (including Apt., 20628 EAST CACTUS WREN	Policy Number:		
City MAYER	State Arizona	ZIP Code 86333	Company NAIC Number

If submitting more photographs than will fit on the preceding page, affix the additional photographs below. Identify all photographs with: date taken; "Front View" and "Rear View"; and, if required, "Right Side View" and "Left Side View." When applicable, photographs must show the foundation with representative examples of the flood openings or vents, as indicated in Section A8.




Photo Three Caption LOOKING SOUTHEASTERLY

Clear Photo Three



Photo Four Caption LOOKING NORTHERLY

Clear Photo Four